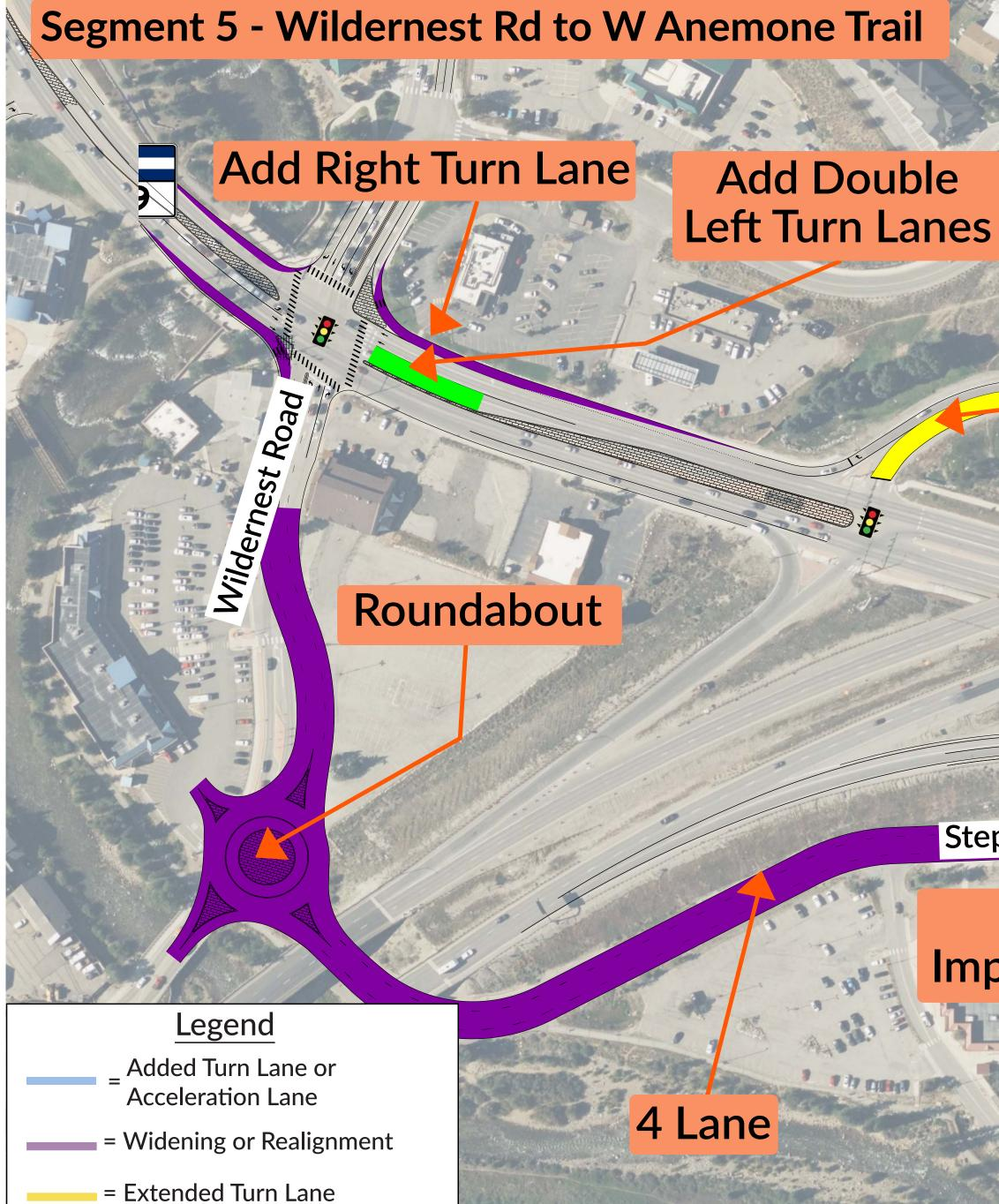
## **Strategy Moving** Mobility Study in Dillon and Silverthorne at US 6 & CO 9 Forward **Strategy 2: Access Management Improvements**



- = Addition of Double Turn Lanes
- = Signalized Intersection



COLORADO **Department of Transportation** 

#### Extend Left **Turn Lanes**

6

#### **Realign Little Beaver Trail**

#### Add Double Left Turn Lanes

Stephens Way

Ramp Improvements

#### **Realign Stephens Way**

= Improvement completed or in design (Ramp Improvements)

### **Add Right Turn Lane**

# **Close Existing Access**

Little Beaver Trail

70

Add Double Left Turn Lanes

### **Restrict Movements**

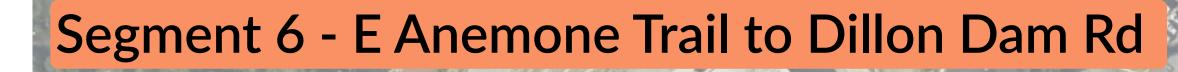
W Anemone Trail



# Mobility Study in Dillon and Silverthorne at US 6 & CO 9

Dillon Ridge Rd

# Strategy 2: Access Management Improvements



#### Add Left Turn Lane

Add Double Left Turn Lanes

#### Accommodate Double Left Turn Lanes

Ο



**COLORADO** Department of Transportation Extend Right Turn Lane

10

Dillon Dam Rd





## **Strategy Moving** Mobility Study in Dillon and Silverthorne at US 6 & CO 9 Forward **Strategy 2: Access Management Improvements**

**Extend Left** 

Turn Lane



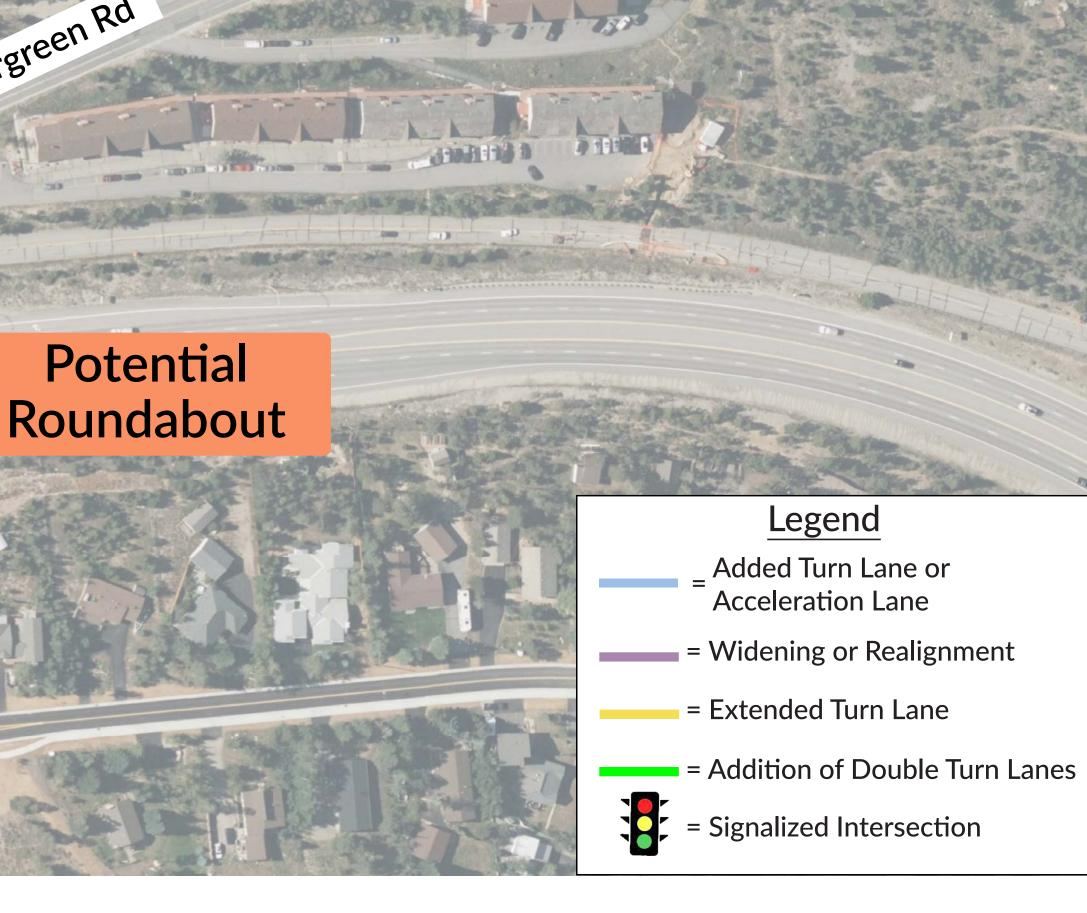






ergreen Rd

Ever



**T** = Improvement completed or in design (Lake Dillon Drive Roundabout)