

WELCOME to the US 6 West/SH 139 Access Management Plan Open House

At tonight's meeting you can:

- Meet the study team
- Find out the study's purpose, process, and schedule
- Learn about the methods and benefits of access management

Study team members wearing name badges can answer your questions and listen to your comments.

Please take a moment to complete a comment form before you leave.

Thank You We Appreciate Your Participation



OVERVIEW

What is an access plan?

 Any intersection or driveway along a roadway is called an access point. The purpose of an access plan is to determine what access points will be allowed, where they will be located, and what kinds of traffic movements will be allowed at each one.

US 6 WEST/SH 139

ACCESS PLAN

What are the goals of the access plan?

- Provide appropriate level of access to properties adjacent to the highway
- Provide for the safe and efficient flow of traffic

Who is conducting the study?

• CDOT, Mesa County, the City of Fruita, and the City of Grand Junction

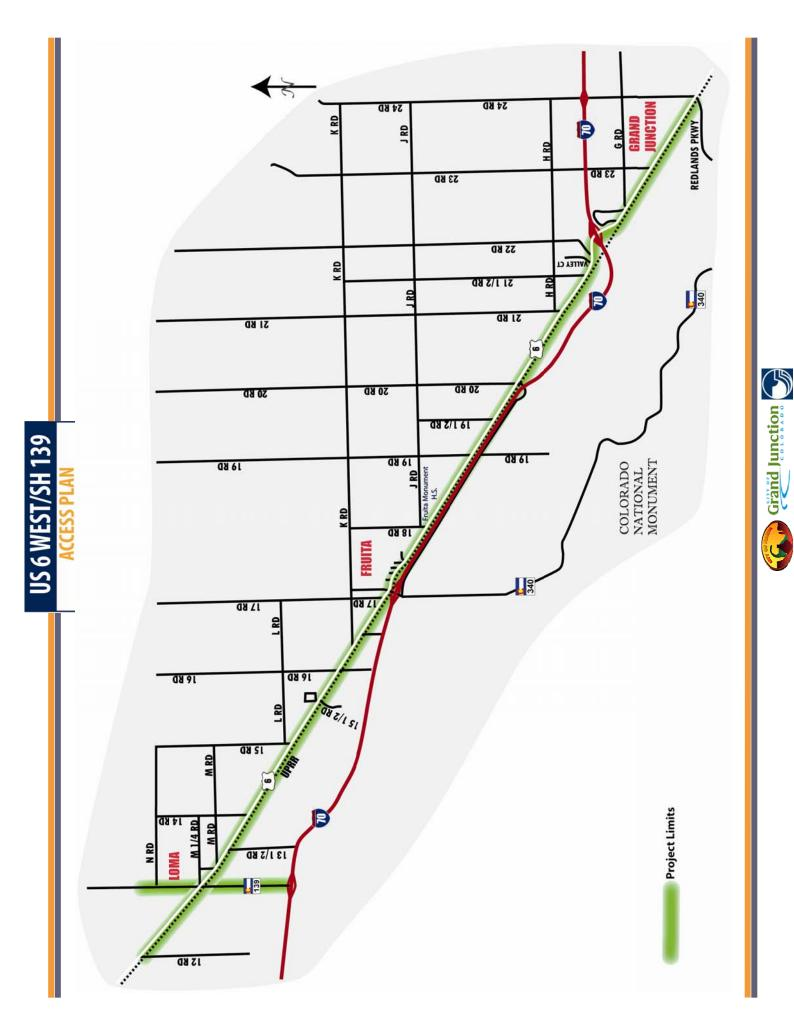
WHY HAVE AN ACCESS PLAN?

Colorado's state highways are a valuable resource and major public and private investment. All users of the state highway system should have the ability to move freely, to travel on a safe highway system, and to expect the efficient expenditure of public funds.

An Access Plan aids in the management of that investment to:

- · Protect the public health, safety, and welfare
- · Maintain smooth traffic flow
- · Maintain the highway storm drainage
- Protect the function of state highways while considering state, regional, and local needs and interests





HOW WILL THE ACCESS PLAN BE DEVELOPED?

US 6 WEST/SH 139

ACCESS PLAN

- Present a draft plan to the public for review
- Modify the draft plan as appropriate based on public comments
- Present the final draft to the public and local elected officials
- · Formally adopt the plan:
 - An Agreement between CDOT, Mesa County, the City of Fruita, and the City of Grand Junction
 - Approval by the Colorado Transportation Commission and the CDOT Chief Engineer

PLAN IMPLEMENTATION

Construction of the recommended access modifications may be completed using pubic and/or private funding. The following cases will trigger construction:

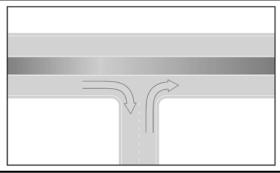
- 1. A property redevelops or changes use. In this case, limited improvements at the specific access point will be required. These improvements will be compatible with the access plan. (Private Funding)
- 2. The City and/or County obtains funding to improve a segment of the Project Corridor or implement an alternate route. (Public Funding)
- 3. State and/or Federal Funding are available to improve a segment of the Project Corridor. (Public Funding)
- 4. Any combination of 1, 2, or 3.





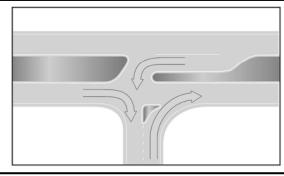
Types of Access

Right-in, Right-out




- Only right turns are allowed
- Traffic median prevents left turns and straight movements—these movements must be completed at another intersection

3/4 Movement

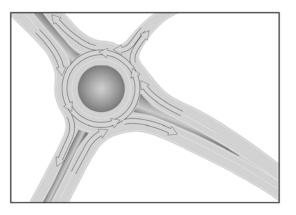


- Right-in, right-out, and left-in are allowed
- Traffic median prevents left-out and straight movements—these movements must be completed at another intersection

Full Movement



• All movements in all directions are allowed



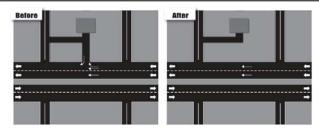


US 6 WEST/SH 139

ACCESS PLAN

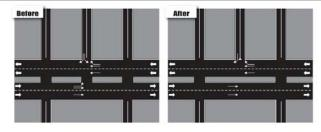
Access Management Methods

Access Elimination



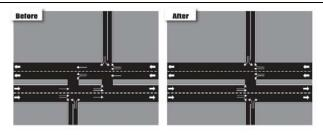
- Access to local properties through secondary roadways
- Consolidate number of access locations where vehicles may enter or exit highway
- Reduce the number of conflict points

Access Conversion with Median Treatment



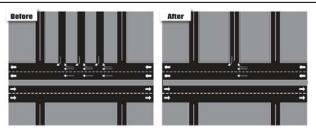
- Eliminate some or all turning movements
- Reduce the number of conflicts between left turning vehicles and through vehicles on the highway

Access Relocation



- Align opposite approaches
- Create a more familiar intersection design

Access Consolidation



- Consolidate adjacent access points into one location
- The number of conflict points are reduced

Location of potential future traffic signals will be established as part of the Access Plan



US 6 WEST/SH 139 Access Plan

Timeline

							2009						
Activity	Jan	Feb	Mar	Apr	May	nn	lul	Aug	Sep	Oct	Nov	Dec	Jan
Information Gathering	L												
Initial Draft of Access Plan		I	I										
Public Open Houses						*							
One-on-One Stakeholder Meetings							*	**					
Refinement of Draft Access Plan													
Public Open House(s)									**				
Recommendations and Draft Report										L			
Agency Review of Report											L	_	
Final Report												*	
City Councils & BOCC Acceptance of Plan												***	
Intergovernmental Agreement										L	I		
State Transportation Commission Presentation													TBD 🖈
Plan Adoption by CDOT													TBD 🖈 🖈



HOW CAN I STAY INVOLVED?

- Sign up to be on the mailing list.
- Complete a comment form. Leave the form at the open house, or send to :

US 6 WEST/SH 139 ACCESS PLAN

US 6 West/SH 139 Access Plan c/o Steve Markovetz Consultant Project Manager Hartwig & Associates, Inc. 304 Inverness Way South, Suite 365 Englewood, CO 80112 smarkovetz@hartwigeng.com

- Attend future public meetings and workshops
- Contact the study team:

Alisa Babler Colorado Department of Transportation 970-683-6274 alisa.babler@dot.state.co.us

Ken Simms Mesa County 970-244-1830 ken.simms@mesacounty.us Ken Haley City of Fruita 970-858-8377 khaley@fruita.org

Jody Kliska City of Grand Junction 970-244-1591 jodyk@ci.grandjct.co.us

• Visit the study web site: www.dot.state.co.us/travelinfo/studies.htm

